# Introduction to Mobile Robotics

## **Graph-Based SLAM**

Wolfram Burgard



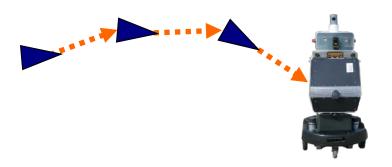
#### Particle Filter: Campus Map



- 30 particles
- 250x250m<sup>2</sup>
- 1.75 km (odometry)
- 20cm resolution during scan matching
- 30cm resolution in final map

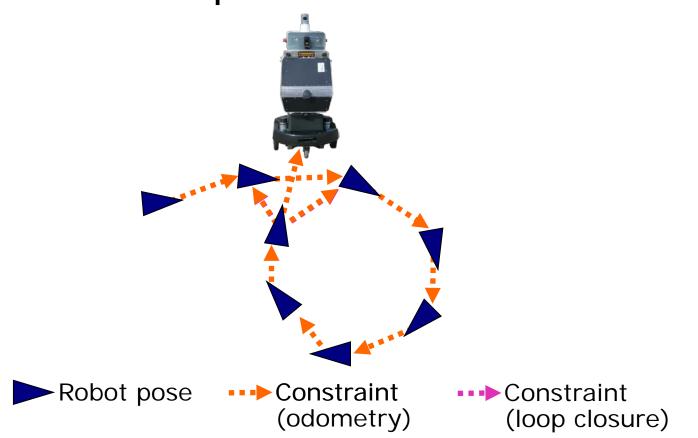
#### **Graph-Based SLAM**

- Constraints connect the poses of the robot while it is moving
- Constraints are inherently uncertain

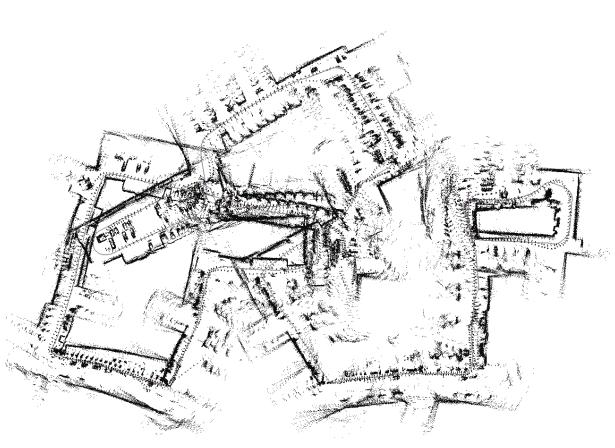


#### **Graph-Based SLAM**

 Observing previously seen areas generates constraints between nonsuccessive poses

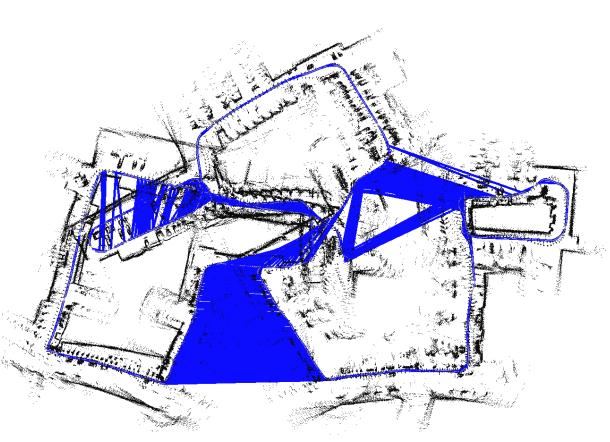


#### **Example: Odometry Map**



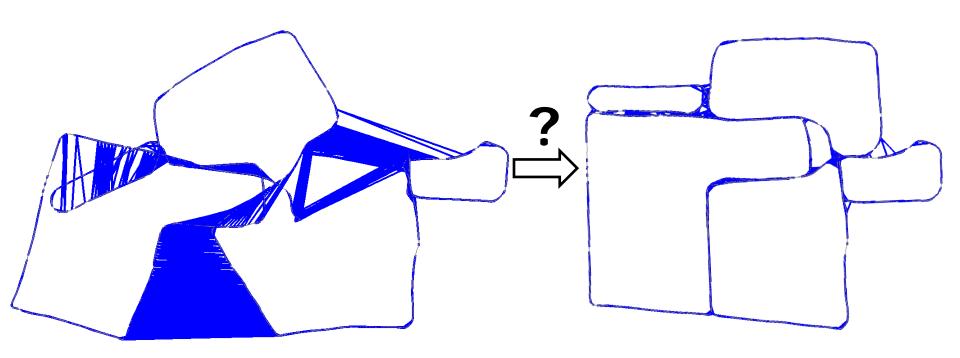


#### **Example: Loop Closures**





#### How to correct the trajectory?

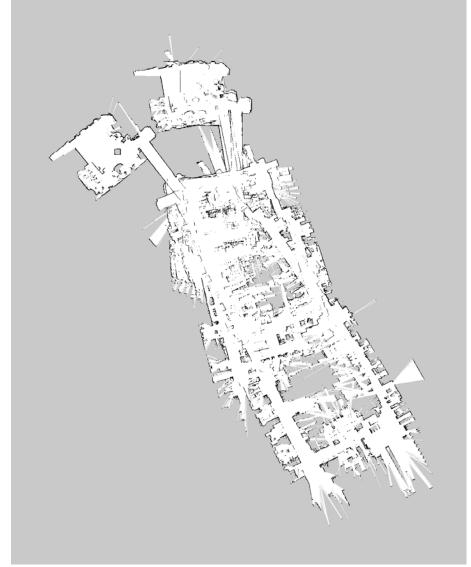


Imagine this to be a system of masses and springs!


#### Idea of Graph-Based SLAM

- Use a graph to represent the problem
- Every node in the graph corresponds to a pose of the robot during mapping
- Every edge between two nodes corresponds to a spatial constraint between them
- Graph-Based SLAM: Build the graph and find a node configuration that minimize the error introduced by the constraints

- Every node in the graph corresponds to a robot position and a laser measurement
- An edge between two nodes represents a spatial constraint between the nodes



- Every node in the graph corresponds to a robot position and a laser measurement
- An edge between two nodes represents a spatial constraint between the nodes

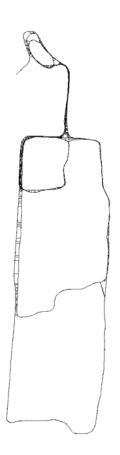


 Once we have the graph, we determine the most likely map by correcting the nodes



 Once we have the graph, we determine the most likely map by correcting the nodes

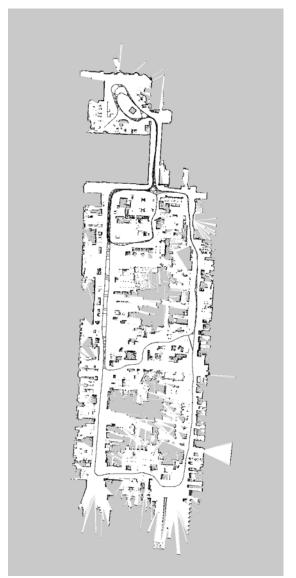
... like this



 Once we have the graph, we determine the most likely map by correcting the nodes

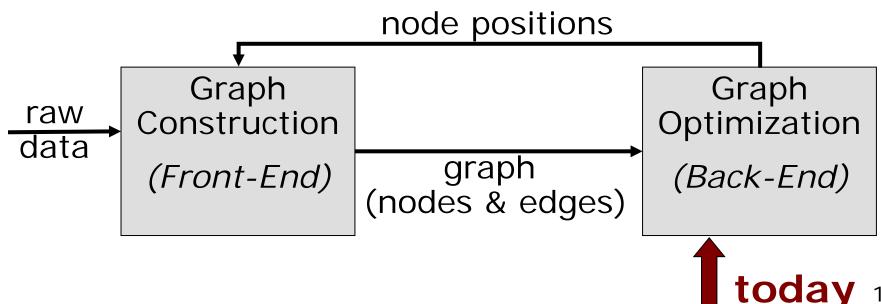
... like this

 Then, we can render a map based on the known poses



#### The Overall SLAM System

- Interplay of front-end and back-end
- A consistent map helps to determine new constraints by reducing the search space
- This lecture focuses only on the optimization



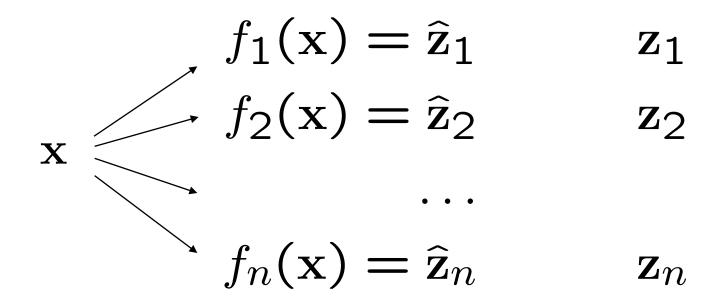
#### Least Squares in General

- Approach for computing a solution for an overdetermined system
- "More equations than unknowns"
- Minimizes the sum of the squared errors in the equations
- Standard approach to a large set of problems

#### **Problem**

- Given a system described by a set of n observation functions  $\{f_i(\mathbf{x})\}_{i=1:n}$
- Let
  - X be the state vector
  - lacksquare lacksquare be a measurement of the state lacksquare
  - $\hat{\mathbf{z}}_i = f_i(\mathbf{x})$  be a function which maps  $\mathbf{x}$  to a predicted measurement  $\hat{\mathbf{z}}_i$
- Given n noisy measurements  $\mathbf{z}_{1:n}$  about the state  $\mathbf{x}$
- Goal: Estimate the state x which bests explains the measurements  $z_{1:n}$

#### **Graphical Explanation**



state (unknown) predicted measurements

real measurements

#### **Error Function**

 Error e<sub>i</sub> is typically the difference between the predicted and actual measurement

$$\mathbf{e}_i(\mathbf{x}) = \mathbf{z}_i - f_i(\mathbf{x})$$

- We assume that the error has zero mean and is normally distributed
- Gaussian error with information matrix  $\Omega_i$
- The squared error of a measurement depends only on the state and is a scalar

$$e_i(\mathbf{x}) = \mathbf{e}_i(\mathbf{x})^T \mathbf{\Omega}_i \mathbf{e}_i(\mathbf{x})$$

#### **Least Squares for SLAM**

- Overdetermined system for estimating the robot's poses given observations
- "More observations than states"
- Minimizes the sum of the squared errors

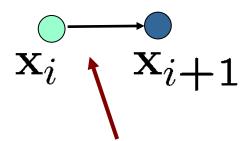
**Today: Application to SLAM** 

#### The Graph

- It consists of n nodes  $\mathbf{x} = \mathbf{x}_{1:n}$
- Each  $\mathbf{x}_i$  is a 2D or 3D transformation (the pose of the robot at time  $t_i$ )
- A constraint/edge exists between the nodes  $\mathbf{x}_i$  and  $\mathbf{x}_j$  if...

#### Create an Edge If... (1)

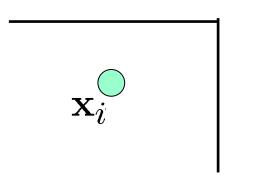
- ...the robot moves from  $x_i$  to  $x_{i+1}$
- Edge corresponds to odometry

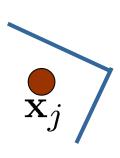


The edge represents the **odometry** measurement

#### Create an Edge If... (2)

- ...the robot observes the same part of the environment from  $\mathbf{x}_i$  and from  $\mathbf{x}_j$
- Construct a **virtual measurement** about the position of  $\mathbf{x}_j$  seen from  $\mathbf{x}_i$



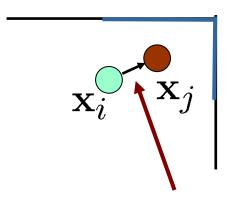


Measurement from  $\mathbf{x}_i$ 

Measurement from  $\mathbf{x}_{j}$ 

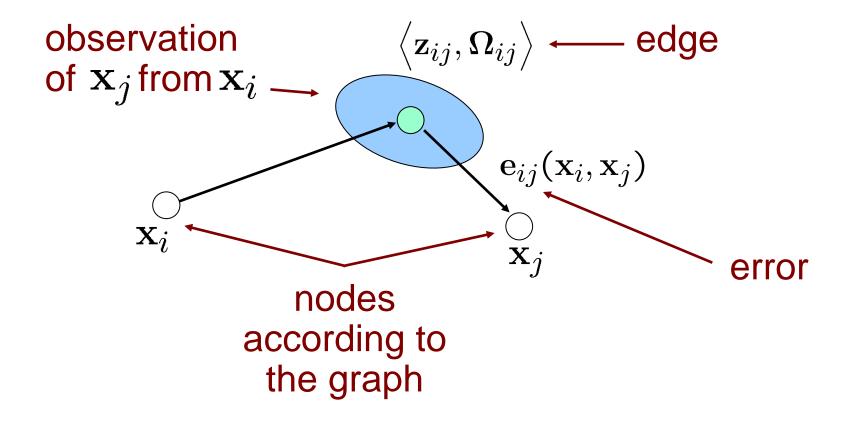
### Create an Edge If... (2)

- ...the robot observes the same part of the environment from  $\mathbf{x}_i$  and from  $\mathbf{x}_j$
- Construct a **virtual measurement** about the position of  $\mathbf{x}_j$  seen from  $\mathbf{x}_i$

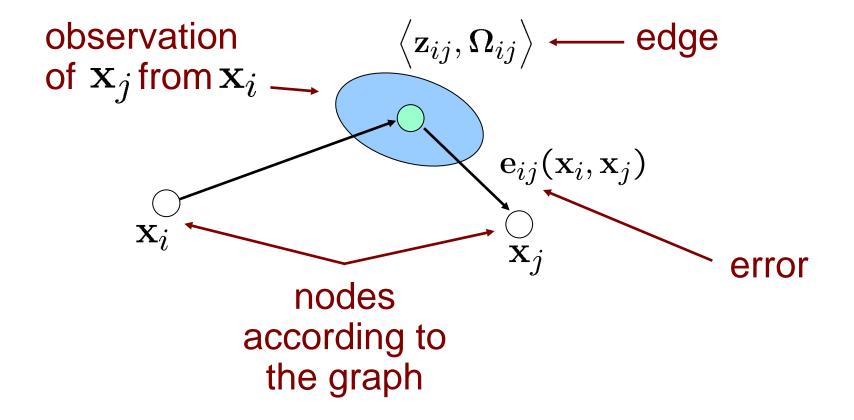


Edge represents the position of  $x_j$  seen from  $x_i$  based on the **observation** 

#### Pose Graph



#### Pose Graph

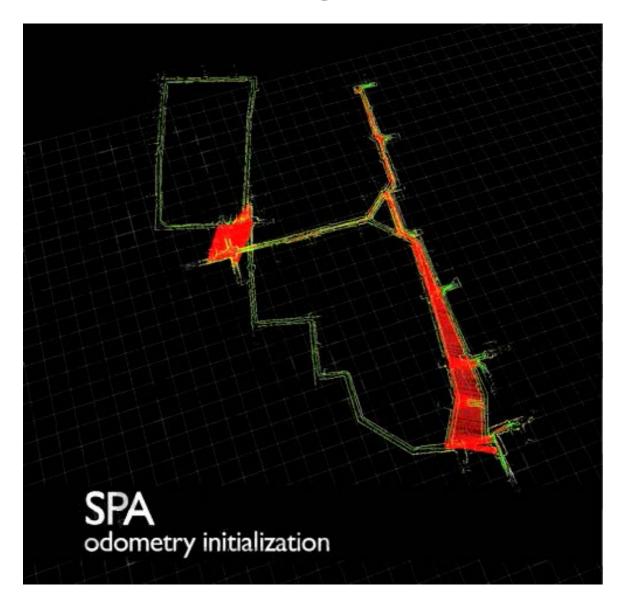


Goal: 
$$\mathbf{x}^* = \underset{\mathbf{x}}{\operatorname{argmin}} \sum_{ij} \mathbf{e}_{ij}^T \mathbf{\Omega}_{ij} \mathbf{e}_{ij}$$


#### Gauss-Newton: The Overall Error Minimization Procedure

- Define the error function
- Linearize the error function
- Compute its derivative
- Set the derivative to zero
- Solve the linear system
- Iterate this procedure until convergence

#### **Sparse Pose Adjustment**




## **Example: CS Campus Freiburg**

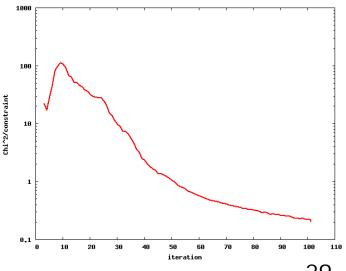




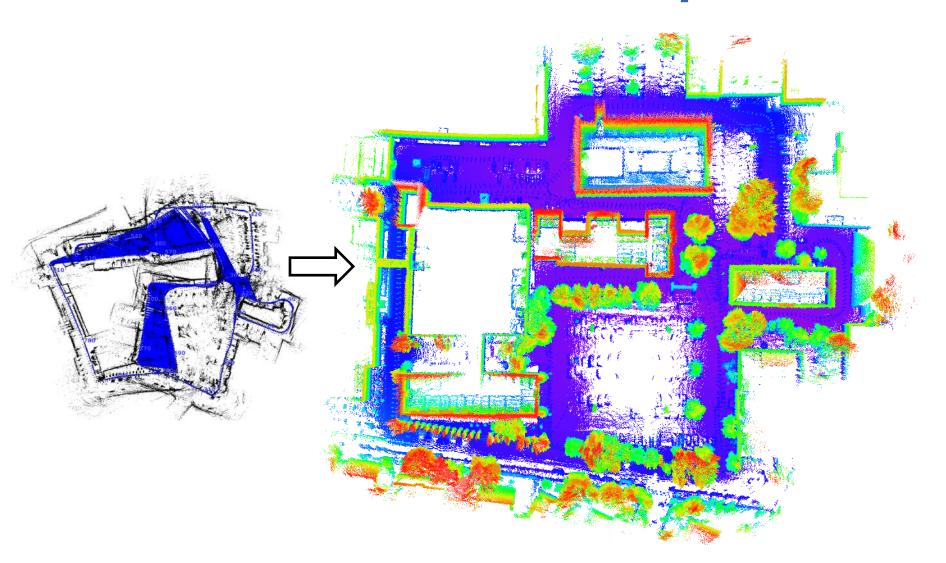
#### There are Variants for 3D



- Highly connected graph
- Poor initial guess
- LU & variants fail
- 2200 nodes
- 8600 constraints



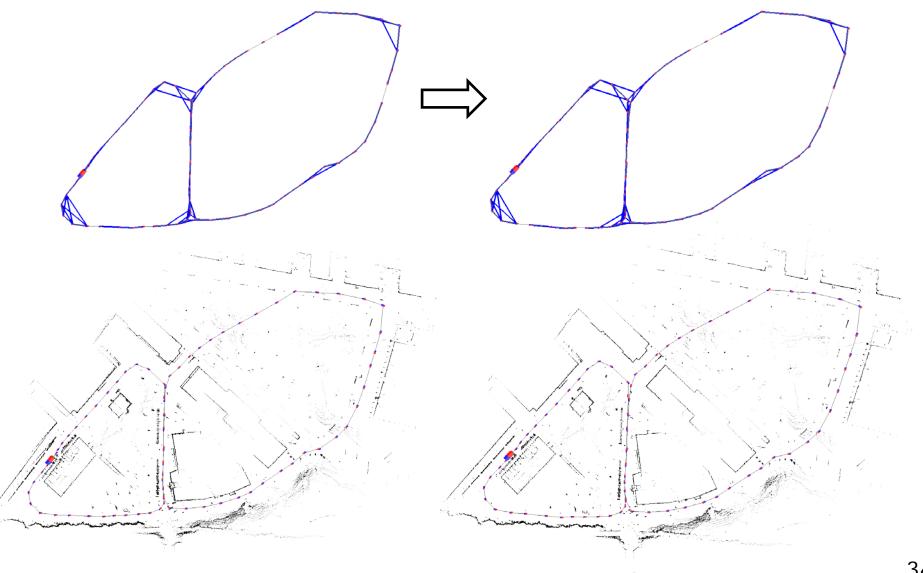
## Hanover2: 3D SLAM Map



### Campus: Scan Matching Map




### **Campus: Graph Optimization**




Campus: SLAM Map

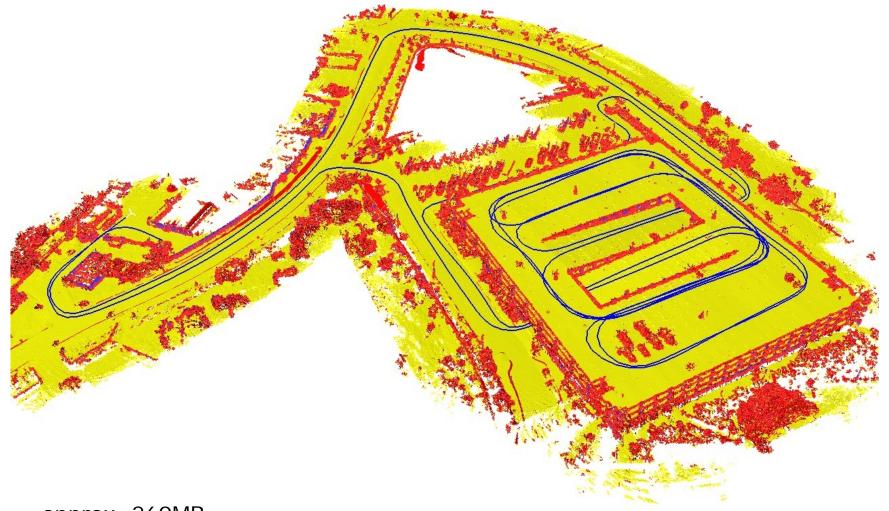
## **Freiburg Campus Octomap**



## **Example: Stanford Garage**



# 3D Map of the Stanford Parking Garage




approx. 260MB

## Application: Navigation with the Autonomous Car Junior

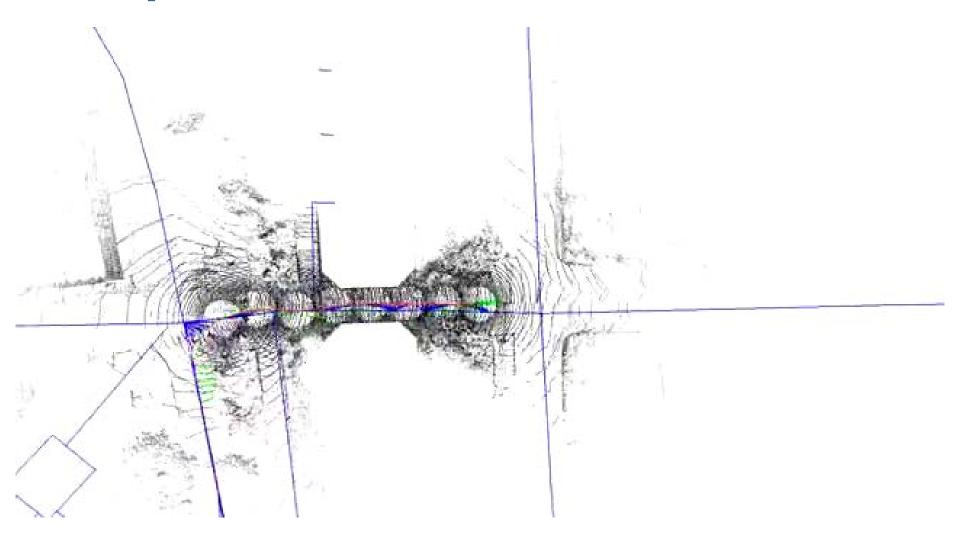
 Task: reach a parking spot on the upper level of the garage.



### **Autonomous Parking**



#### **Graph-SLAM with more Sensors**



Graph SLAM is flexible regarding additional information (GPS, IMU, road network matches, ...)

#### Conclusions

- The back-end part of the SLAM problem can be effectively solved with Gauss-Newton error minimization
- Error functions compute the mismatch between the state and the observations
- Currently one of the state-of-the-art solutions for SLAM